

**Project Location** 



#### **Existing Conditions**

- 2-lane rural section
- Moderate utilities
- Lacking bike/ped amenities



#### Purpose of Project

- Provide last multi-lane section to complete Tryon Road corridor improvements from US 64 in Cary to US 70/401 in Raleigh
- Improve traffic operations and relieve congestion
- Add bike/ped facilities



#### **Typical Section**

- 4-lane median divided
- 5-ft wide bike lane
- 6-ft wide sidewalk



#### **Project Challenges**

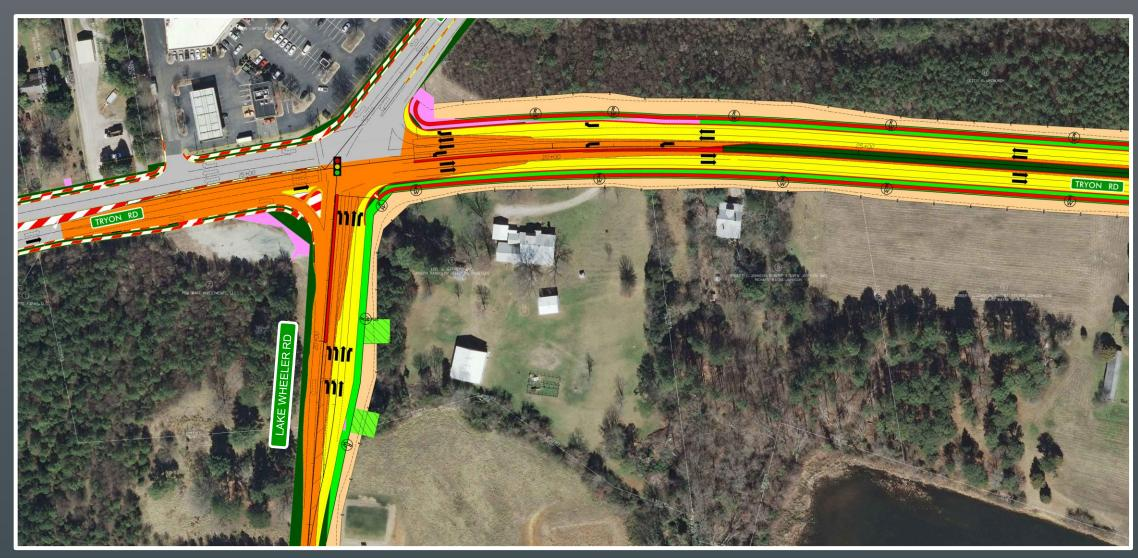
- Subdivision entrances
- Intersections
- Raleigh Golf Association
- Historic Landmark
- Utilities



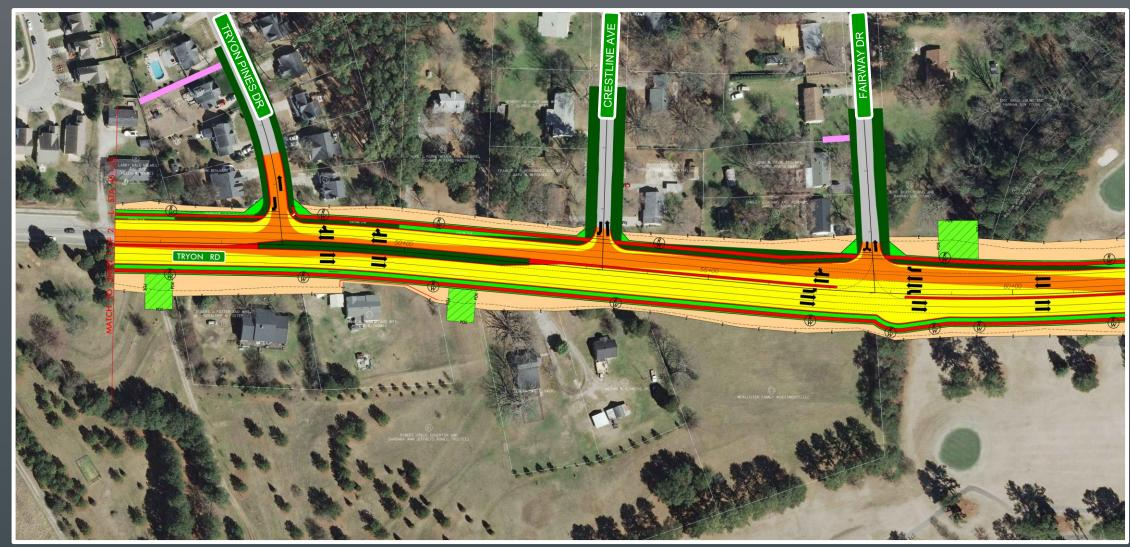
#### **Stormwater Management**


- 80% in Swift Creek Watershed
- 20% in Walnut Creek Watershed
- Utilize NCDOT Toolbox for Stormwater Management
- Preformed Scour Holes
- Rip Rap Energy Dissipaters

















#### **Landscape Treatment**

- Native and naturalized plants
- Low maintenance, drought tolerant
- Human scale
- Seasonal & sensory interest
- Wildlife habitat enhancement
- Bioretention areas
- Meet sight distance requirements
- Avoid utility conflicts
- CPTED principles
  - Personal safety
  - Pedestrian safety



Susan

#### Project Schedule

- First Public Meeting December 2017
- Second Public Meeting Spring 2018
- City Council Public Hearing Spring 2018
- Right-of-Way Acquisition Winter 2019
- 100% Complete Plans Winter 2019
- Letting/Award Contract Spring 2019
- Complete Construction Winter 2020

#### Questions

• ???



