ORDINANCE NO. (2019) 19 ZC 784

AN ORDINANCE TO AMEND THE ZONING ORDINANCE OF THE CITY OF RALEIGH WHICH INCLUDES THE ZONING DISTRICT MAP

BE IT ORDAINED BY THE CITY COUNCIL OF THE CITY OF RALEIGH:

Section 1. That Part 10 of the City of Raleigh Code, which includes the Zoning District Map, be and the same if hereby amended as follows:

 Z-16-19 – Fayetteville Street, on its west side, between West Martin Street and West Hargett Street, being Wake County PINs 1703688302, 1703688257, 1703688159, 1703688146, 1703688143, 1703688048, 1703688065, 1703688042, 1703679916, & 1703678946. Approximately 1.52 acres rezoned to Downtown Mixed Use-40 Stories-Shopfront-Conditional Use (DX-40-SH-CU)

Conditions dated: September 13, 2019


For those subject properties facing Fayetteville Street and Hargett Street with the addresses: 208 Fayetteville Street, 216 Fayetteville Street, 220 Fayetteville Street, 224 Fayetteville Street, 228 Fayetteville Street, 230 Fayetteville Street and 19 West Hargett Street, the existing front building façades (defined in the table below) shall be preserved and maintained, including during and after future construction and development of the properties consistent with the attached exhibits corresponding to each front building facade included in the rezoning. Such exhibits depict the front façades of the buildings as of the effective date of the zoning ordinance. Areas with hatching on the exhibits can be modified in accordance with the UDO and any Certificate of Appropriateness. Window openings on the upper stories shall be preserved and maintained, but replacement windows will be allowed. The configuration of window panes in replacement windows will be based on existing window pane configuration or on a historically appropriate configuration. The City shall not issue site plan approval for development on the subject properties without preserving the front façades as shown on the attached exhibits.

A minimum twelve feet (12') building stepback shall be provided at the top of the buildings listed above on the side that faces Fayetteville Street. The stepback does not apply to 19 West Hargett Street.

Subject Property	Front Façades to be Preserved
208 Fayetteville Street	Fayetteville Street
216 Fayetteville Street	Fayetteville Street
220 Fayetteville Street	Fayetteville Street
224 Fayetteville Street	Fayetteville Street
228 Fayetteville Street	Fayetteville Street
230 Fayetteville Street	Fayetteville Street
19 West Hargett Street	Hargett Street, Salisbury Street

There shall be no driveway access to the subject properties from Fayetteville Street.


Page 2 Effective: 11/6/19



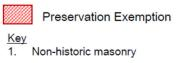


Preservation Exemption

Key 1. Non-historic masonry














Preservation Exemption

1

Key 1. Non-historic masonry



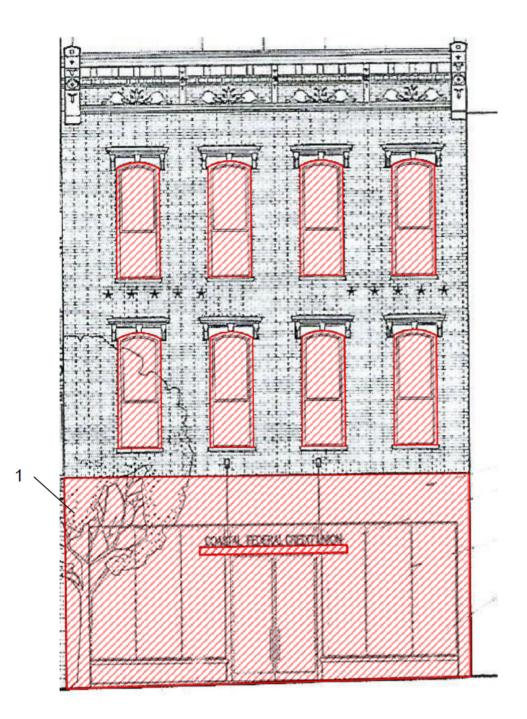




Preservation Exemption

<u>Key</u> 1. No

. Non-historic material







Preservation Exemption

Key 1. Non-historic masonry



Page 12 Effective: 11/6/19

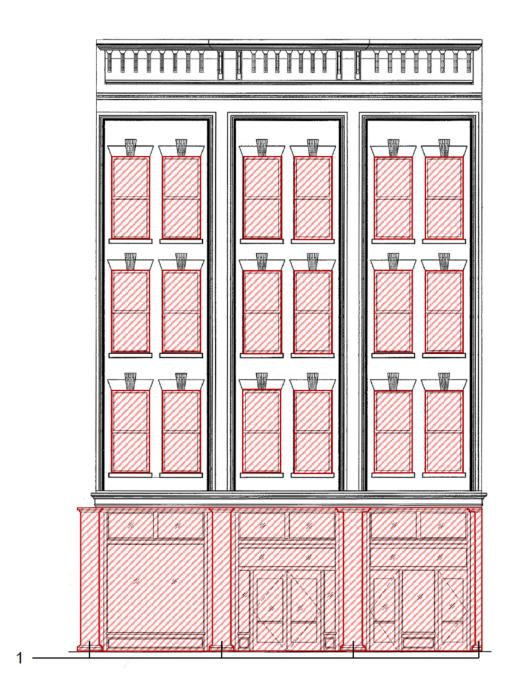




Preservation Exemption

Key

1. Non-historic masonry



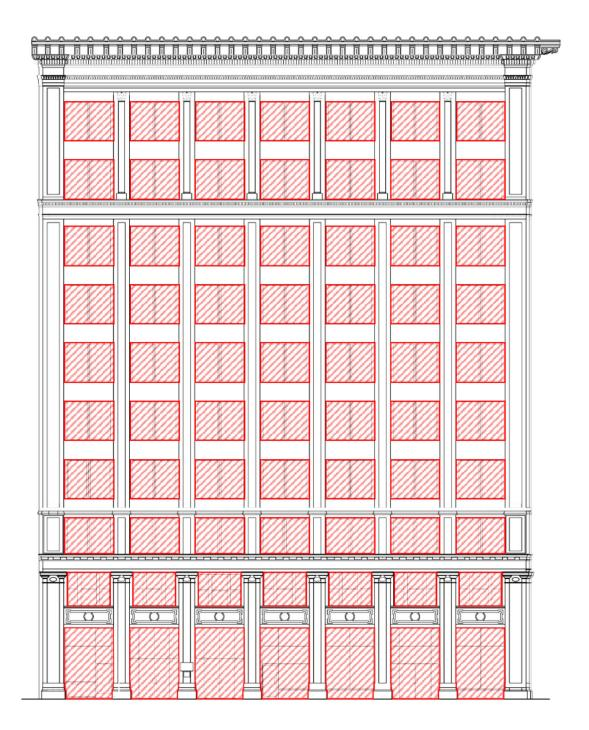


19 W Hargett Street (Hargett Street Façade)

19 W Hargett Street (Hargett Street Façade)



Preservation Exemption







19 W Hargett Street (Salisbury Street Façade)



 $\overline{\mathbf{O}}$

2. TCZ-1-19 – 5001 Spring Forest Road, being Wake County PIN #1736173814, revise the zoning conditions as approved in Conditional Use Case Z-47-08 as follows:

Conditions dated:June 4, 2009Conditions revised:November 6, 2019

As used herein, the "Property" refers to that certain parcel of land containing approximately 11.2 acres located at the northwestern quadrant of the intersection of Louisburg Road and Spring Forest Road, and having Wake County PIN 1736-17-3184.

- (a) The following uses shall be prohibited upon the Property:
 - Hotel/motel;
 - Manufacturing all types;
 - Heliport;
 - Telecommunication tower;
 - Adult establishment;
 - Commercial parking lot;
 - Remote parking lot;
 - Bar, nightclub, tavern, lounge;
 - Vehicle sales/rental;
 - Detention center, jail, prison;
 - Vehicle repair (minor);
 - Vehicle repair (major);
 - Car wash;
 - Outdoor sports or entertainment.
- (b) Upon development, the Zone A protective yard required as part of the neighborhood transition under Section 3.5 of the Unified Development Ordinance shall be limited to the Type 3 (wide) option described therein, provided that Zone A shall not be less than 70 feet in width, and a Zone B protective yard not less than 30 feet in width shall also be provided. Additionally, Tree Conservation Area, not less than 35 feet in width, shall be provided in all areas along the Property's Old Elizabeth Road frontage (excepting an area reasonably required to permit connection of public utilities to Old Elizabeth Road) and along the common boundary between the Property and the Adjacent Parcels, as defined below, that meet the requirements for Tree Conservation Area pursuant to Section 9.1 of the Unified Development Ordinance. For those portions of the common boundary between the Property and the Adjacent Parcels where Tree Conservation Area required under this paragraph cannot be provided per the standards of Section 9.1 of the Unified Development Ordinance and for which the Zone A protective yard shall be 70 feet in width, the plantings required in the Zone A protective yard shall be a minimum of 8 shade trees, 7 understory trees, and 80 shrubs per 100 lineal feet. "Adjacent Parcels" are those parcels most recently conveyed pursuant to deeds recorded at the following locations in the Wake County Registry: Book 9133 Page 473; Book 17451 Page 2025; Book 16004 Page 1792; Book 15387 Page 1216.
- (c) Except for safety fencing, any walls or fences established pursuant to this condition shall be solid, except for gates to access and maintain utilities,

stormwater control facilities and vegetation located in the buffer, and may consist of a mix of materials, including but not limited to brick, metal, PVC pipe and wood. Any gate located in a wall or fence established pursuant to this condition shall include a lock.

- (d) Any building containing any residential use shall have a minimum roof pitch of at least 4:12.
- (e) The exterior of any building containing any residential use shall consist of a mix of brick/masonry, cementitous material, and miratek or hardee material. The facades of any building containing any residential use that face any adjacent R-6 zoning district or public rights-of-way shall consist of at least twenty (20) percent masonry materials, excluding the area of windows and porch openings. Vinyl siding shall be prohibited on any building containing any residential use constructed on the Property.
- (f) The maximum height for any building containing retail uses shall be limited to thirty (30) feet and two (2) stories in height.
- (g) There shall be no access, vehicular or pedestrian, to the Property from Holly Drive or Old Elizabeth Road.
- (h) Any building containing any retail use with hours of operation after 11:00 p.m. or before 6:00 a.m. shall be located within three hundred (300) feet of the public right-of-way along Louisburg Road or Spring Forest Road.
- (i) A minimum of 80% of occupied dwelling units shall be occupied by at least one individual 55 years of age or older.
- (j) No more than 200 dwelling units shall be permitted on the Property.
- **3.** TCZ-2-19 4501 Duraleigh Road, being wake County PIN #0786406422, revise the zoning conditions as approved in Conditional Use Case Z-40-01 as follows:

Conditions dated: May 23, 2001 Conditions revised: November 6, 2019

- 1. Prior to redevelopment of the property, the parcels will be recombined into a single parcel.
- 2. The building setback from Duraleigh Road shall be a minimum of twenty (20) feet. The area within this setback shall remain primarily (at least 51%) vegetated.
- 3. Site lighting including wallpack fixtures be of a full cut-off design. All pole mounted lighting be limited to 18 feet in height.

Section 2. That all laws and clauses of laws in conflict herewith are hereby repealed to the extent of such conflict.

Section 3. If this ordinance or any application thereof is held invalid as to any person or application thereof, such invalidity shall not affect other provisions or applications of the ordinances which can be given separate effect and to that end the provisions of this ordinance are declared to be severable.

Section 4. This ordinance is being adopted following a recommendation from the Raleigh City Planning Commission and a duly advertised public hearing of the Raleigh City Council.

Section 5. That this ordinance shall become effective as indicated below.

Adopted: November 6, 2019

Effective: November 6, 2019

Distribution: Development Services City Planning Inspections City Attorney Transcription Services - Taylor